# Facts and Figures

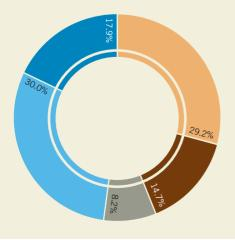
Indicators	FY 2001	FY 2002	FY 2003	FY 2004	FY 2005	FY 2005 Target
WITS Participation Rate (%)	100	100	100	100	100	100
WITS Project Ratio (%)	212	188	190	181	172	170
WITS Implementation Ratio (%)	100	100	100	100	100	100
SSS Participation Rate	100	100	100	100	100	100
SSS Suggestion Ratio	5.30	5.23	5.07	5.10	5.20	5.00
SSS Implementation Ratio	0.67	0.63	0.78	0.60	0.62	0.53

## Awards

ASEAN Energy Award
Energy Efficient Building Award, BCA Awards
Excellent Service Award – 1 Star, 6 Gold and 1 Silver
GOLD Singapore HEALTH Award
Job Re-creation Programme Award
National IQC Convention – 2 Gold
Plaque of Commendation, NTUC May Day Awards
SHARE Gold Award

## **Staff Information**

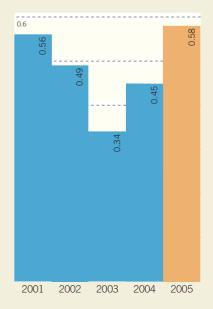
Staff Strength		733
Indicators	FY 2005	FY 2005 Target
Training Places (%)	85.9	75



## Breakdown of Staff Strength by Educational Level

Degree & above	: 214
Diploma	: 108
GCE "A" Level	: 60
Secondary & "O" Level	: 220
Primary & below	: 131

## Staff Turnover Rate (%)



Regional	Parks <sup>6</sup>	Managed	by NParks
----------	--------------------	---------	-----------

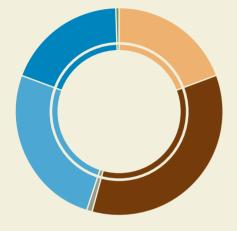
Parks	Area (ha)
Ang Mo Kio Town Garden East	4.88
Ang Mo Kio Town Garden West	20.63
Bedok Reservoir Park	42.62
Bedok Town Park	14.62
Bishan Park	60.24
Botanic Gardens	52.34
Bt. Batok Nature Park	35.74
Bt. Timah Nature Reserve	162.64
Central Catchment Nature Reserve	455.00
Changi Beach Park	31.11
Choa Chu Kang Park	5.00
Clementi Woods Park	11.73
Duxton Plain Park	1.80
East Coast Park	185.47
Empress Place	1.52
Esplanade Park	2.40
Fort Canning Park	17.96
Hindhede Nature Park	10.39
Hong Lim Park	0.94
Istana Park	1.30
Kallang Riverside Park	4.81
Kent Ridge Park	46.52
Kranji Nature Trail	38.00
Kim Seng Park	0.90
Labrador Nature Reserve	16.76
Little Guilin	42.16
Lower Seletar Reservoir Park	3.30
Marina City Park	26.24
Marina Padang	4.30

Parks Marina Promenade Mount Faber Park one-north Park Pasir Ris Park	Area (ha)   8.17   56.46   3.31   70.52   14.01   8.50
Mount Faber Park one-north Park Pasir Ris Park	56.46 3.31 70.52 14.01 8.50
one-north Park Pasir Ris Park	3.31 70.52 14.01 8.50
Pasir Ris Park	70.52 14.01 8.50
	14.01 8.50
	8.50
Pasir Ris Town Park	
Pearl's Hill City Park	10.00
Punggol Park	16.30
River Valley Rd/Clemenceau Ave Open Space	1.22
Sembawang Park	15.48
Sungei Buloh Wetland Reserve	131.37
SunPlaza Park	9.58
Telok Blangah Hill Park	34.49
Telok Ayer Green	0.13
Tiong Bahru Park	3.00
Toa Payoh Town Park	4.78
Upper Peirce Reservoir	12.00
War Memorial Park	1.64
Waterboat House Garden	0.06
West Coast Park	50.00
Windsor Interim Green	60.00
Woodlands Town Garden	10.94
Yishun Park	13.86
Zhenghua Park	13.50
Sub-Total	1,840.64
Offshore Islands	
Pulau Ubin Recreation Area	518.91
(Aik Hwa Quarry)	36.93
Coney Island	50.00
Sub-Total	605.84
Total	2,446.48

<sup>6</sup> Regional Parks are designed and managed to provide the richest possible experience to the widest possible segment of the population.

As at August 2006

Total Number of Parks Maintained	: 314
Regional Parks	: 52
Neighbourhood Parks	: 243
Park Connectors	: 19



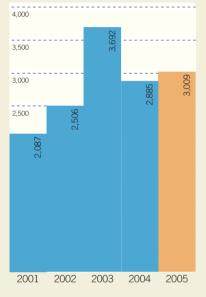
Total Area Maintained	: 9,534.6 ha
Parks, Playgrounds, Park Connectors and Open Spaces	: 1,841.9 ha*
Nature Reserves (Bukit Timah Nature Reserve, Central Catchment Nature Reserve, Sungei Buloh Wetland Reserve and Labrador Nature Reserve)	: 3,326.2 ha
Istana and Parliament House	: 42 ha
Roadside Gardens	: 2,480.2 ha
Vacant State Land	: 1,835.5 ha
Government Premises	: 8.8 ha

\* Does not include Bukit Timah Nature Reserve, Central Catchment Nature Reserve, Sungei Buloh Wetland Reserve and 10 ha from Labrador Nature Reserve which has been computed under Nature Reserves.

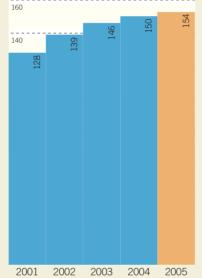


Sungei Buloh Wetland Reserve

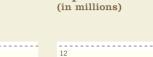
### **Park Performances** and Activities

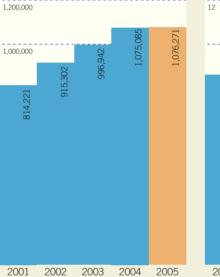


#### Participating Organisations in the Adopt-A-Park Scheme



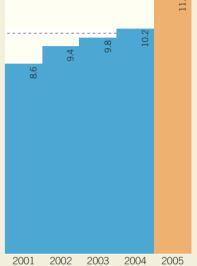
### **Population of Trees**





00

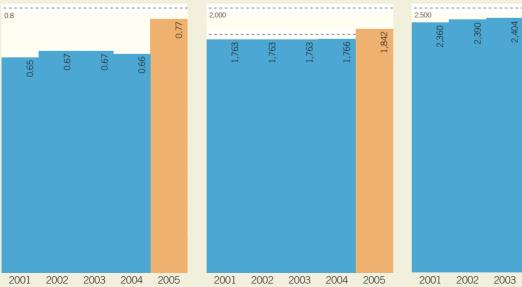
**Population of Shrubs** 



**Park Provision** (ha per 'ooo population)

Parks, Playgrounds, Park Connectors and Open Spaces Maintained by NParks (ha)

**Roadside Gardens** Maintained by NParks (ha)



480 \$

2004 2005



Fort Canning Park

